



### Park to Playa Trail

#### Representatives:

- Karly Katona, Deputy for Sustainability & Economic Development,
  Office of Supervisor Mark Ridley-Thomas
- David McNeill, Executive Officer, Baldwin Hills Conservancy
- Hayden Sohm, Deputy Director, County of Los Angeles Department of Parks and Recreation
- Rudolph Galindo, Management Analyst, City of Culver City
- Ana Straabe, Deputy Chief/Project Manager, Mountains Recreation & Conservation Authority
- Randy Anderson, Principal-in-Charge, Alta Planning + Design
- Greg Maher, Senior Designer/Project Manager, Alta Planning + Design

#### **Project Partners**

- Mountains Recreation & Conservation Authority
- Baldwin Hills Regional Conservation Authority
- Baldwin Hills Conservancy
- Office of Los Angeles County Supervisor Mark Ridley-Thomas
- Alta Planning + Design

- County of Los Angeles Department of Parks and Recreation
- State of California Department of Parks and Recreation
- City of Los Angeles
- City of Culver City

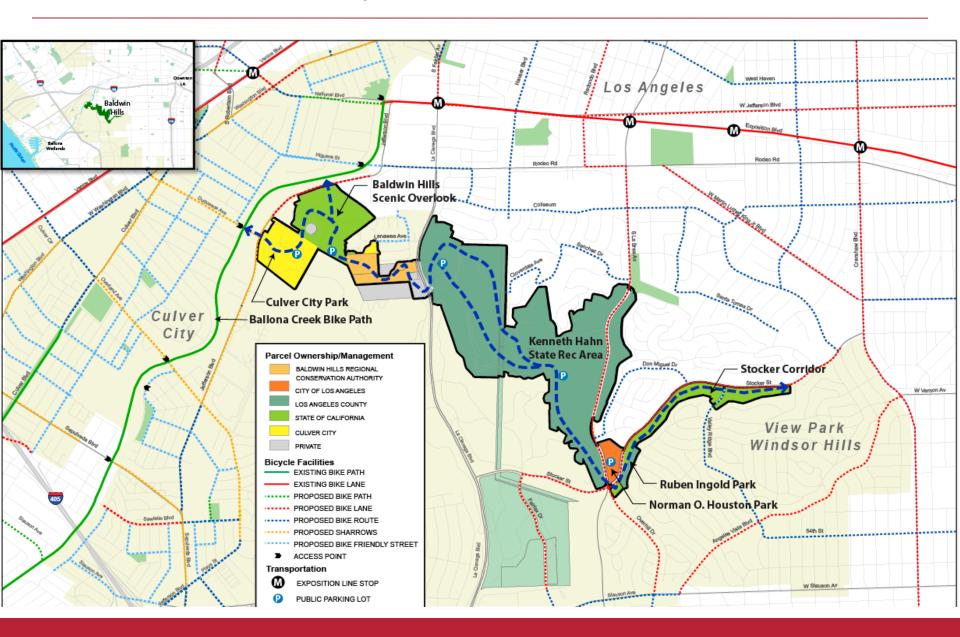


### Meeting Agenda

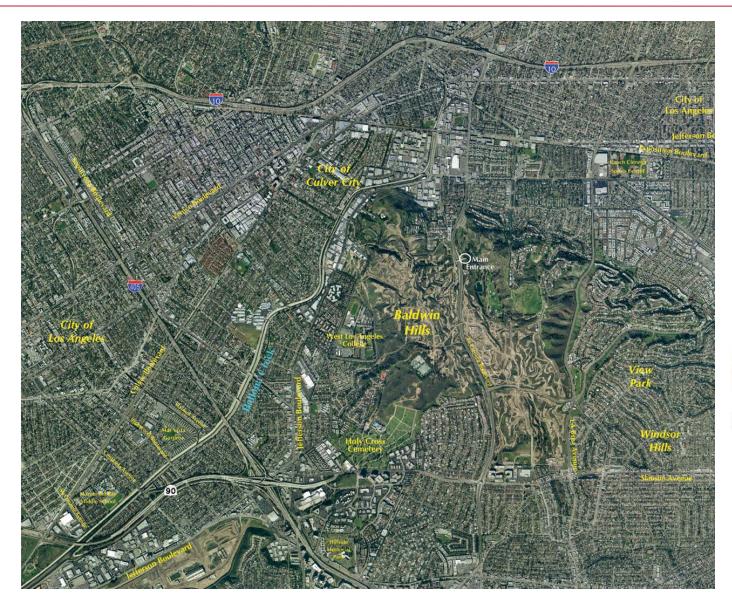
- Introductions
- Project Overview
- Case Studies
- Key Concerns
- Next Steps
- Q and A



## Park to Playa Trail Corridor - Overview



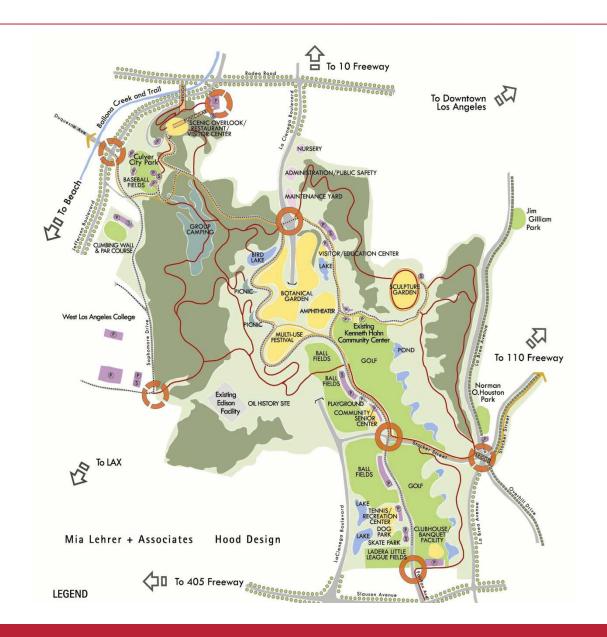
## **Baldwin Hills Conservancy Territory**








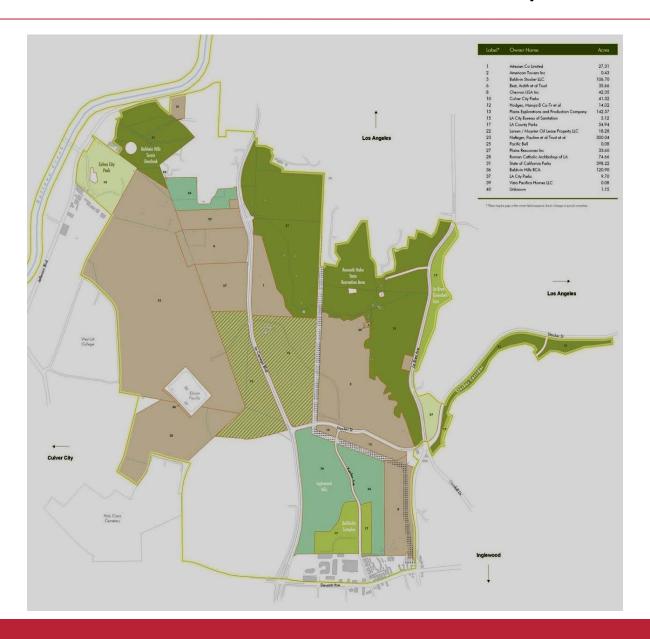
#### **Baldwin Hills Park Lands**



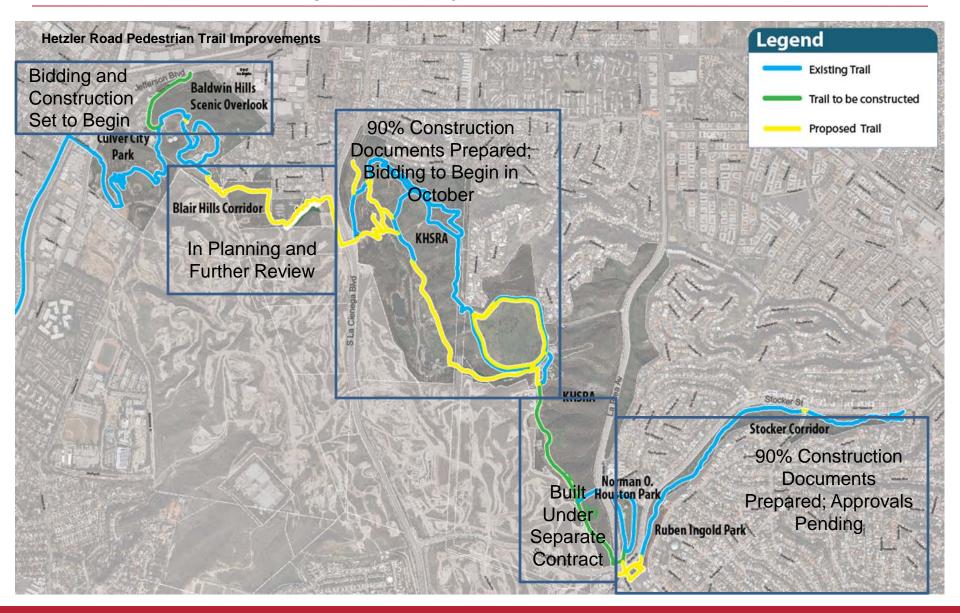





## Baldwin Hills Area Ownership



# **Project Implementation**



## La Cienega Gateway



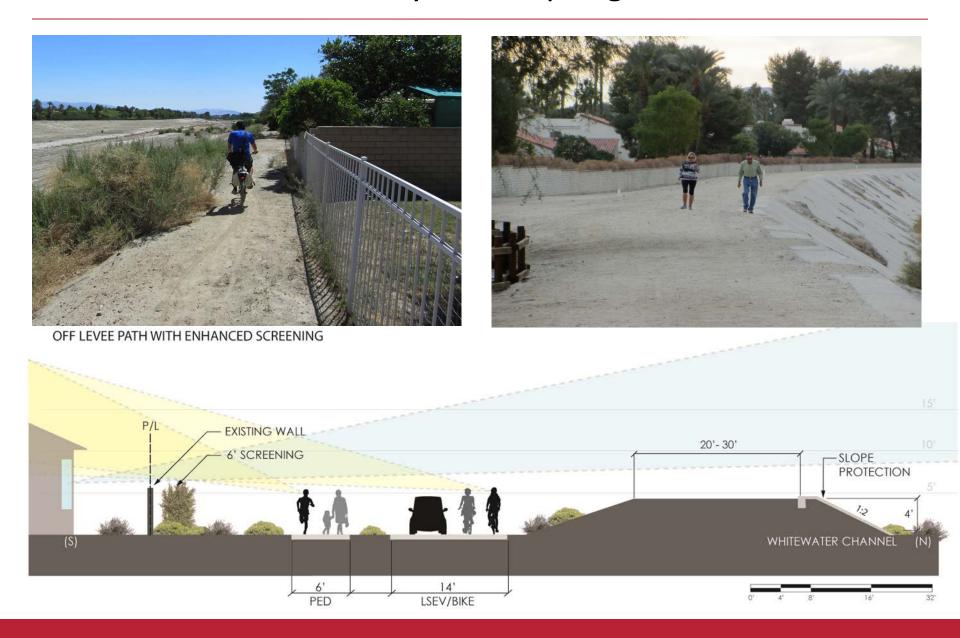
## Case Study: Live Oak, CA







## Case Study: Palm Springs, CA



### Successful Residential Adjacent Trails in LA County

- Bellflower Bike Trail, Bellflower, CA
- Ballona Creek Trail, Playa del Rey to Culver City, CA
- Whittier Greenway Trail, Whittier, CA
- Compton Creek Bike Path, Compton, CA
- Southern Avenue Greenway, Lynwood, CA
- Hermosa Valley Greenbelt, Hermosa and Manhattan Beach, CA
- Horse Lane Trail, La Canada-Flintridge, CA
- Avocado Heights Trail, La Puente, CA
- Flint Canyon Trail, La Canada-Flintridge, CA



HERMOSA VALLEY GREENBELT



AVOCADO HEIGHTS TRAIL



WHITTIER GREENWAY TRAIL

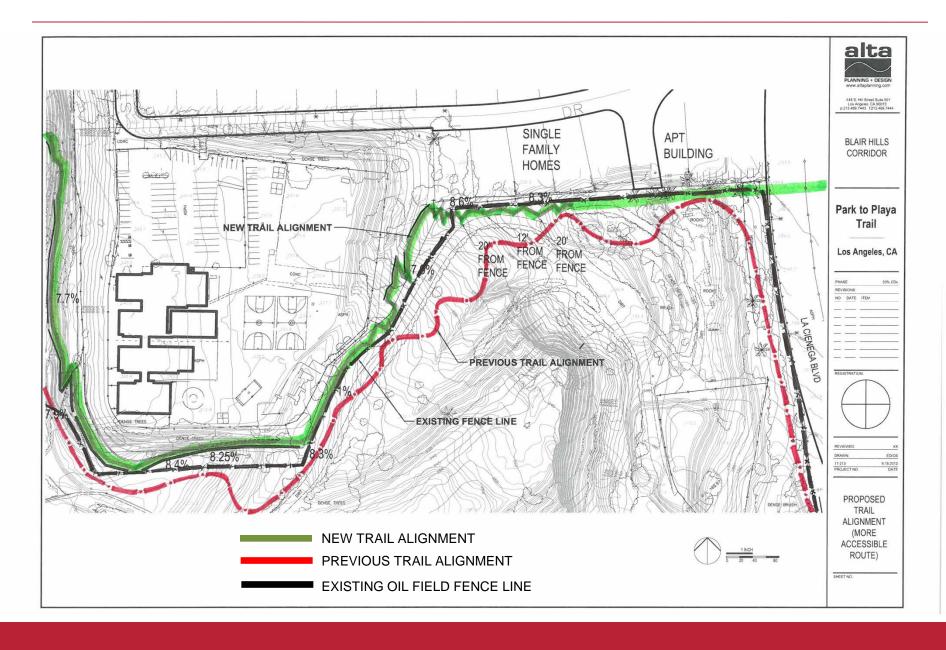


FLINT CANYON TRAIL


### Trail Alignment- Segment C



## Previous / New Trail Alignment



# Pedestrian Bridge Option 1



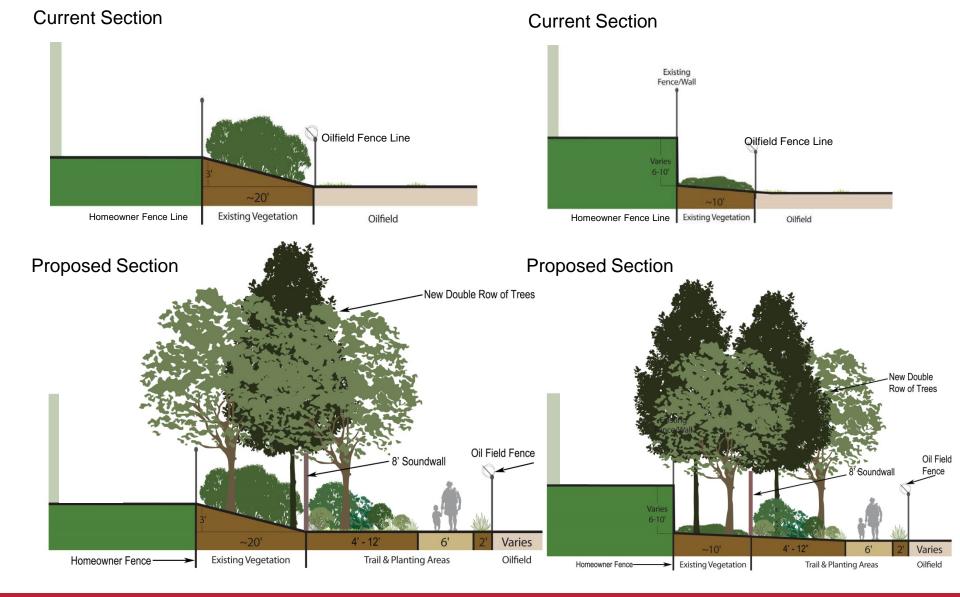
# Pedestrian Bridge Option 2



# **Key Concerns**



#### Concern: Visibility



## Concern: Visibility





## Concern: Visibility





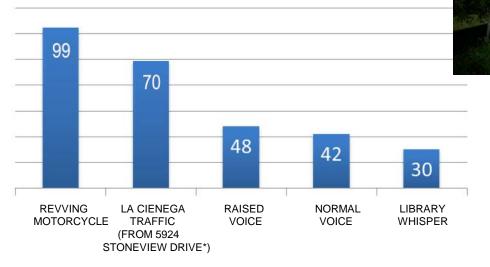
### Concern: Noise

#### Mitigation Techniques:


- Trail Courtesy Signage
- Additional Customized Landscaping
- Sound Wall
- Visual and Sound Screening on the Pedestrian Bridge/Ramp



#### Decibel Levels at 20 feet away








<sup>\*</sup>Source: CEQA Document for Park to Playa Trail, January 2013

# **Concern: Security**

- Monitoring by the Sheriff's Department
- Trail closure from dusk to dawn
- Security gates at entries to the trail
- No amenities provided for this portion
- "Eyes on the Trail" / "See and be Seen"
- Clear separation between public/private uses
- Scheduled maintenance including trash and landscape/brush trimming



## Concern: Security

- Urban trails do not increase crime
- Urban trails are regarded as neighborhood improvements

("Bike Path Phobia", Parks and Recreation Magazine 2000)

- Trails reduce crime by cleaning up the unmaintained landscape
- Attract those people who will use the trail for recreation
- Police report lack of crime by prohibiting vehicle use, due to no access of a criminal/escape mode
   ("Rail-Trails and Safe Communities", Rails to Trails Conservancy, January 1998)
- Litter not an issue on developed and maintained trails
- 97% had no major crime issues over a two-year period

(National Survey of 372 trails in 1995-96)

- When trail is proposed: 75% of adjacent homeowners had concerns
- After trail is established: <6% of adjacent homeowners had concerns</li>

(MN study of trail-adjacent landowner attitudes to vandalism and crime)

1.25 break-ins per year, less than neighborhood average

(Burke Gilman Trail, WA - 12 miles/8 years of data)

65% of adjacent residents say that the trail enhanced quality of life for the neighborhood

(Brushy Creek, Santa Rosa, CA)

## Concern: Property Values

#### Most highly visited, desirable, and expensive locations to live adjacent to trails and parks:



**Beach Trails** – Millions of visitors / homes above \$2 million



**Central Park, New York** – Most expensive/desired homes in the Country



**Augustus Hawkins Park, Compton** - Property values drastically increased after construction



**Griffith Park, Los Angeles** 



**Presidio, San Francisco** – High visitation, high property values



San Gabriel River Greenway, Lakewood – Residents became supportive after being fearful and have taken down their block walls

## Concern: Property Values

- \$510 higher median home values for every ¼ mile closer to a trail in Minneapolis-St. Paul
- 11% higher values for homes within ½ mi. of Monon Trail (IN)
- 6% higher values *near* trail; 0% difference *adjacent* to Burke-Gillman Trail (WA) compared to similar homes not near
- 61% of owners adjacent to Luce Line Trail (MN) noted an <u>increase</u> in their property value as a result of the trail
- Realizing the selling power of greenways, developers added \$5,000 to the price of 40 homes adjacent to the regional trail and they were the first to sell.
- Developers also brand developments to include the trail as an amenity and part of its identity. (Iron Horse Trail, Concord CA)
- Lots adjacent to trail sold faster and for average of 9% more than properties not located next to the trail (WN).



## **Next Steps**

- Determine mitigation techniques
- Confirm alignment of pedestrian bridge and trail
- Begin Construction Documents (CDs)
- Complete CEQA Amendment
- Follow-up Community Meeting / 30% CDs



## Questions

**Karly Katona**, Deputy for Sustainability & Economic Development Office of Supervisor Mark Ridley-Thomas 213-974-2222 kkatona@bos.lacounty.gov

**Ana Straabe**, Deputy Chief of Urban Projects and Watershed Planning Mountains Recreation and Conservation Authority 323-221-9944 ext.107 ana.straabe@mrca.ca.gov

**Greg Maher**, Senior Designer, Project Manager Alta Planning + Design, Los Angeles 213-489-7443 ext. 103 <a href="mailto:gregmaher@altaplanning.com">gregmaher@altaplanning.com</a>

